SPECIAL FEATURE: REPORT

Biodiversity and Ecosystem Services: Importance of Cities for post 2010 perspective

Landscape ecology and urban biodiversity in tropical Indonesian cities

Hadi Susilo Arifin · Nobukazu Nakagoshi

Received: 19 June 2010/Revised: 5 December 2010/Accepted: 5 December 2010/Published online: 22 January 2011 © International Consortium of Landscape and Ecological Engineering and Springer 2011

Abstract Indonesia has recently been faced with a number of great problems: poverty, natural disasters such as tsunami, earthquakes, flooding and typhoons, volcanic eruptions, loss of biodiversity, decreasing water quality and quantity, increased pollution, and aesthetic degradation of the landscape. These disturbances have been caused by rapid changes in land use and land cover, deforestation, the application of monoculture farming systems in commercial agriculture, urbanization, industrialization, and other types of infrastructure development. The government, urban communities and companies have promoted some programs to ameliorate the problem of environmental degradation. The government has ratified law no. 26/2007 as a commitment to sustainability; this law ensures that cities are obliged to provide green open spaces covering a minimum of 30% of urbanized areas. Many metropolitan cities have feverishly enacted policies to promote greening programs, such as those applied in Jakarta. However, a new town-Sentul City-has engaged in policies that aim to create a well-designed eco-city with urban greenery and ecological networks. This new policy is supposed to herald a better future for urban quality. It is expected that green spaces will provide environmental services: water resource

management, biodiversity conservation, carbon sequestration, and landscape beauty.

Keywords Biodiversity · Carbon sequestration · Ecological network · Ecosystem services · Green space · Indigenous species

Introduction

Indonesia is a country that comprises an archipelago which stretches from the West to the East. Landscapes, land uses and land cover are changing rapidly in Indonesia in response to a variety of economic, demographic and policy factors, especially after the economic and political crises of 1997-1998. Landscape changes due to changes in agricultural activities toward industrialization, urbanization, and commercial agricultural land have become serious matters of environmental degradation (Arifin et al. 2007), and have resulted in decreased green open spaces, increased water-soil-air pollution, and a loss of agrobiodiversity in the most populated island, Java. Although urbanization is a vital process and one necessary for human development, it has been occurring much faster in developing countries, such as Indonesia, Vietnam, etc., where it has had a negative impact on city dwellers, the environment, and biodiversity (Pham and Nakagoshi 2007).

Urban and suburban parks can play an important role in the conservation of biodiversity. Such parks can have high species richness, especially if they consist of various moreor-less seminatural habitats (Cornelis and Hermy 2004). Park area is the main factor that causes variations in biodiversity, so large parks contribute more to the conservation of biodiversity than small ones. It is well known that the urban landscape depends on the surrounding area, such

H. S. Arifin (⊠)

Landscape Management Laboratory, Department of Landscape Architecture, Faculty of Agriculture, Bogor Agricultural University (IPB), Jl Meranti Kampus Dramaga, Bogor 16680, Indonesia

e-mail: hsarifin@ipb.ac.id; dedhsa@yahoo.com

N. Nakagoshi

Graduate School for International Development and Cooperation (IDEC), Hiroshima University, Higashi-Hiroshima 739-8529, Japan



as suburban, rural, and bioregional landscapes that are seen in ecological watershed units. The uniqueness of urban biodiversity is influenced by the ecological networks among land uses in rural, suburban and urban landscapes. Therefore, ecological landscape management practices at rural, suburban, urban and regional scales should be integrated into planning based on the landscape unit—a landscape with a variety of physiographical characteristics within a watershed, from the upstream to the downstream regions (Arifin et al. 2009a, b).

The integration or segregation of land-use planning and management in agroforestry landscapes is driven by water resources, biodiversity, livelihoods, economic factors, land-use planning, culture, and governance (Fig. 1). Biodiversity conservation is firmly linked to ecosystem services, including GHG emissions. Changes in land use from the natural forest, which has a high biodiversity, to plantations (which mostly employ monoculture farming) have resulted in reduced C stocks. In Indonesia, monoculture systems such as oil palm and coffee plantations have C stocks that are 6-31% lower than the natural forest (Lasco 2002). By promoting land-use systems that have higher C contents than the existing plant community, net gains in C stocks (and hence sequestration) can be realized. The most significant increases in C storage can be achieved by moving from lower-biomass land-use systems (e.g., grasslands, agricultural fallows, and permanent shrublands) to tree-based systems (Roshetko et al. 2007). The objective of this paper is to review scientific publications on landscape ecology and present an overview of recent studies on urban biodiversity in a tropical country, Indonesia. This paper is a response to the continuing deterioration and fragmentation of natural areas, especially in Indonesia. We believe that it is important to conserve biodiversity through urban greening programs and ecological networks in order

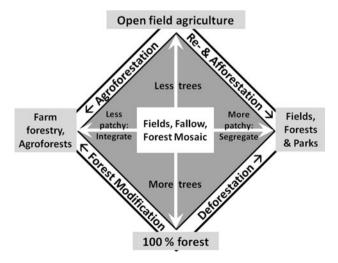



Fig. 1 Integrated and segregated planning and management in a landscape agroforestry system (van Noordwijk 2006)



Biodiversity overview and environmental services

Indonesian biodiversity

The total terrestrial area of Indonesia is 187.9 million ha, and 137.09 million ha or 70% of the country's total area is forested. It is very important to conserve these forests, such as evergreen mountain forests, evergreen lowland forests, mangrove forests and swamp forests, in order to preserve biodiversity in Indonesia. Based on data from the Indonesian Ministry of Forestry (Departemen Kehutanan 2008), forests in Indonesia encompass conservation forests (23.54 million ha), protected forests (31.60 million ha), and production forests (81.95 ha).

Although it has only 1.3% of the world's terrestrial area, Indonesia has 17% of all of the world's species. Based on the number of flora and fauna bioresources, the United Nations Environment Programme (UNEP) has positioned Indonesia among the ten countries with mega-biodiversity; it is the world's third most mega-diverse country, after Brazil and Congo. It is also among the top five most plantdiverse countries, with more than 38,000 plant species, 55% of which are endemic species (Asis 2010; LIPI 2010). Therefore, Indonesia is one of the world's ecological hotspots. However, the deforestation rate in Indonesia is the highest in the world: forest is disappearing from Indonesia at a rate of 3.8 million ha annually or 7.2 ha per minute. The World Resource Institute (WRI) reported that only 20% of the original 130 million ha of Indonesian forest remains. About 72% of this natural forest has been converted into settlements, industrial areas, agricultural areas, estate plantations, grazing areas, etc. Forty-four percent of this natural habitat has been put to other uses in rural areas. The huge forest fires that occurred in Borneo in the second half of the 1990s have also added their share to the area affected by logging and agriculture (Roos 2003).

Biodiversity and the Green City concept

The rapidly growing world population is exerting great pressure on the lands, waters, and energy resources that are



essential to tropical agricultural/rural communities and their bioresources. By 2030, more than 60% of the world population will live in cities, up from almost half now and just a third in 1950. This urban growth poses huge problems, ranging from clean water supplies to trash collection. Already, one of every three urban dwellers lives in a slum. It is therefore important for us to create green cities. Complementing this initiative is the goal of the United Nations to halve poverty by 2015. This goal will not be met unless city planning becomes less haphazard.

Indonesia's population is more than 224 million; it is the world's fourth most populous country after China, India, and the United States of America. There are more than 300 ethnic groups scattered throughout the region, with more than 60% of the population residing on Java, which only accounts for about 7% of the area of Indonesia. In the Java–Bali region, ca. 55% (2008) of the population is already living in cities. It is estimated that in 2025 65% of Indonesia's population (or around 180 million people) will occupy urban areas, primarily in 16 large metropolitan cities. Land use and land cover are changing very quickly in Indonesia. Indonesian cities have experienced a reduction in green open spaces from an average range of 35–10% during the past four decades (1970–2009).

In order to respond to this situation, the central government has enacted law no. 26/2007, in compliance with an overall commitment to sustainability. This law dictates that cities should be obliged to provide enough green open spaces in urbanized areas, as the key element of green infrastructure. Here, "enough" means a minimum proportion of 30% of the urban area (Kirmanto 2009). Such green open spaces in the urban areas include fields with vegetation and trees that can provide economic benefit for the people (Deni 2009). This new policy is supposed to herald a better future for urban quality. Green open spaces have several benefits, such as water and soil preservation, biological diversity conservation, and the minimization of air pollution.

Some green movements such as green and clean programs, eco green city campaigns and tree planting movements at local, regional and national levels are promoted by governments, nongovernmental organizations, companies, as well as community groups (Arifin 2009). These activities will only prove effective for environmental mitigation if environmental degradation and deforestation are stopped. Maintaining biodiversity in urban green spaces can help to sequester CO_2 emissions and produce O_2 (Jo 2002), purify air and water, regulate the microclimate, and reduce noise (Bolund and Hunhammar 1999).

Arifin (2009) stated that "green city" is a term applied to a sustainable city or an ecological city. Activists mark June 5, the date of the first environmental summit in Stockholm in 1972, as UN World Environment Day. The

2005 theme for UN World Environment Day was "greener planning for cities." Many cities have been hit by air pollution, fouled rivers, and poor sanitation. In San Francisco, the main host of the 2005 event, mayors from more than 50 cities, including Shanghai, Kabul, Buenos Aires, Sydney, Phnom Penh, Jakarta, Rome and Istanbul, planned to sign up for a scheme setting new green standards for cities. Cities would be ranked from zero to four stars according to their compliance with a set of 21 targets. All around the world, from Australia to Zimbabwe, activists staged rallies, cleaned up litter, organized poetry competitions or planted trees.

The green city theme is related to urban environmental management and ISO 14001 at the level of a city. The development and implementation of an environmental management system (EMS) at the level of a city is a complex task involving a myriad of tasks and actors. UNEP's International Environmental Technology Centre recommends three steps when extrapolating ISO 14001 to the level of a city (Srinivas 2006): step 1 (promotion of eco-offices): reduction of energy use, reduction of water use, reduction of solid wastes, promotion of recycling, and green procurement; step 2 (promotion of eco-project): use of e-friendly materials, use of e-friendly equipment, acceleration of the use of recycled materials, green public engineering works, the development of green technology, and the promotion of greening; step 3 (green city planning): the setting of green guidelines for public works, the setting of green guidelines for housing, enhancement of public transportation, capacity building, and the application of an environmental management system to the whole city. Recently, a new city in Indonesia—Sentul City in Bogor, West Java—has been promoting policies aimed at creating an eco/green/sustainable city, which is in line with ISO 14001.

Singapore, a developed country, has grown into a vital global city housing a population of more than 4 million residents. Since it is a city state with an area of 682.7 km² and a population of 4.17 million in 2002, Singapore ranks as one of the most densely populated cities in the world (Tan 2006). The greenway movement in Singapore began in the late 1980s as a proposal for an island-wide network of green corridors. The Singapore experience provides a model for greenway planning and implementation for other rapidly urbanizing cities in Asia. Singapore's greenways play a vital role as vegetated linkages that provide a protected path and cover for wildlife to move from one habitat to another, thereby increasing biodiversity throughout the island.

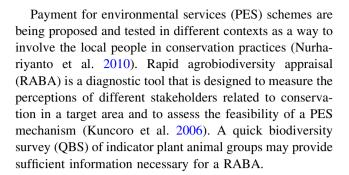
Pekarangans (Indonesian home gardens), a traditional biodiversity–low carbon system in Indonesia that establishes green procurement, promotes greening, species diversity and biodiversity, and sets green guidelines, plays



an important role in sustaining the ecosystem at present (and will do in the future). Pekarangans are a common smallholder agroforestry system used in Indonesia and throughout the tropics, from the rural to urban areas (Arifin 1998). These species-rich, tree-based systems produce nonwood and wood products for both home use and for selling at markets. High biodiversity is an intrinsic property of these home gardens (Kumar 2006), which presumably favors greater net primary productivity (NPP) and higher C sequestration potential than monospecific production systems. The projections of Roshetko et al. (2002) reveal that, depending on the management options employed, the timeaveraged aboveground C stocks of pekarangan systems can vary from 30 to 123 Mg C ha⁻¹. These projected timeaveraged aboveground C stocks of pekarangans are substantially higher than those of Imperata cassava systems (2.2 Mg C ha⁻¹), which is a vegetation type grown extensively in the Lampung study area. Pekarangan research (Roshetko et al. 2002) showed that, due to their high biomasses, these systems simultaneously offer the potential for carbon storage. While their small sizes limit the amount of C stored by individual smallholder agroforestry systems, on a per area basis these systems can store as much C as some secondary forests. In aggregate, smallholder pekarangan agroforestry systems can contribute significantly to a region's carbon budget while simultaneously enhancing smallholder livelihoods. A field study in Lampung, Indonesia indicates that pekarangans with an average age of 13 years store 35.3 Mg C ha⁻¹ in their aboveground biomass, which is on a par with the C stocks reported for similar-aged secondary forests in the same area (Roshetko et al. 2002).

Some experimental evidence also suggests that plant diversity and composition influence the enhancement of biomass and C acquisition in ecosystems subjected to elevated atmospheric CO_2 concentrations (Kumar 2006). Reich et al. (2001) reported that biomass accumulation was greater in species-rich than in species-poor experimental populations under conditions of CO_2 and N fertilization. By extension, home gardens, which are inherently species rich, may trap progressively greater quantities of atmospheric CO_2 under rising levels of this gas.

If the use of pekarangan systems and other smallholder tree-based systems was to expand in currently degraded and underutilized lands, such as *Imperata* grasslands, the C sequestration potential would be about 80 Mg C ha⁻¹, although this would vary considerably depending on species composition and management practices. A clear opportunity exists to induce management that leads to higher C stocks at the systems level. However, incentive mechanisms are needed to ensure that smallholders will benefit from selecting management practices that favor higher C stocks.



Urban biodiversity and green network studies

Metropolitan Jakarta

The capital city, Jakarta, is a trendsetter for the other metropolitan cities in Indonesia. Any attainment of Jakarta progressiveness would generally be tracked by the other cities. Kim et al. (2006) classified the urban green spaces in Jakarta into four types based on land-use type and function: public park, village green space, nursery, or roadside green space. Based on the research results from 11 urban spaces in Jakarta, a total of 80 woody species were found in the tree layer.

Roadside green spaces consist of linear corridors between sidewalks. *Pterecarpus indica* is the predominant roadside tree species, but we also found some flowering shrubs and palmae in the medians of roads (Fig. 2). Curbs of islands at crossroads were planted with relatively few tree species due to the need for lower plants, such as flowering annual plants and bushes. One hundred nineteen tree species were identified among 25,706 individual trees located in 113 roadside green spaces of five municipalities in Jakarta. Eighty-three tree species were recorded in South Jakarta, 59 species in Central Jakarta, 70 species in West Jakarta, 69 species in North Jakarta, and 69 species in East Jakarta (Nasrullah et al. 2009).

According to the above study, ten tree species were the species most frequently found (78.8% of population) in the roadside green belts: Swietenea macrophylla, Pterocarpus indicus, Mimusops elengi, Polyalthya fragrans, Cerbera manghas, Ficus benjamina, Diallium indum, Ryostonea regia, Polyaltya longifolia, and Bauhinia purpurea. Furthermore, nine tree species were found to be the most common in Central Jakarta (Canarium indicum, Tamarindus indica, Khaya senegalensis), West Jakarta (Ficus lyrata, Artocarpus integer, Samanea saman, East Jakarta (Areca catechu, Mangifera indica), and North Jakarta (Tamarindus indica, Cocos nucifera). Tree species mobility, dynamics and transportation are faster and easier in the global era. However, for biodiversity conservation programs, indigenous species are better than exotic ones.











Fig. 2 Green spaces at the sides and medians of roads containing trees species in Jakarta (*left-right Pterecarpus indica* is the predominant roadside tree species; a multi-strata of trees, shrubs and bushes;

small flowering trees and shrubs; and palmae in the median of the road landscape)

Table 1 The most frequent species of roadside trees in Jakarta and their origins

No.	Species ^a	Origin	Exotic/native	
1	Swietenea macrophylla	Latin America	Exotic	
2	Pterocarpus indicus Willd.	Indonesia	Native	
3	Mimusops elengi L.	Indonesia	Native	
4	Polyalthya fragrans	India	Exotic	
5	Cerbera manghas L.	Indonesia	Native	
6	Ficus benjamina	Indonesia	Native	
7	Diallium indum	Indonesia	Native	
8	Ryostonia regia	Latin America	Exotic	
9	Polyaltya longifolia	India	Exotic	
10	Bauhinia purpurea	Asia Continental	Exotic	
11	Canarium indicum L.	Indonesia, New Guinea	Native	
12	Tamarindus indica L.	Tropical Africa, West Asia	Exotic	
13	Khaya senegalensis	Africa	Exotic	
14	Ficus lyrata Wareb.	Africa	Exotic	
15	Artocarpus integer (Thunb.) Merr.	Thailand, Malaysia, Indonesia	Native	
16	Samanea saman (Jacq.) Merr.	Tropical America	Exotic	
17	Cocos nucifera L.	Pantropical	Native	
18	Areca catechu L.	India-Indonesia	Native	
19	Mangifera indica L.	India-Burma	Exotic	

^a Nasrullah et al. (2009)

Therefore, we identified the origins of these species (Table 1). Among 19 species that were recognizable, only nine (47.4%) were native species of Indonesia. The use of native or indigenous species in urban greening programs is encouraged in order to maintain species conservation ex situ.

As a comparison, Pham and Nakagoshi (2008) performed research in the downtown area of the ancient city of Hanoi, Vietnam. There are a variety of higher plant species in Hanoi: 644 species belonging to 247 genera and 157 families. In particular, there are 13 valuable and rare plant species and 150 non-native species belonging to 78 genera and 54 families.

Bogor City and the Botanic Garden

Based on regional planning regulations, the Bogor Municipality will be developed as a growing center of the VII Region (the Bogor Regency context). This region supported a population of 1.5 million in 2009 (the Jakarta–Bogor–Depok–Tangerang–Bekasi region context); it acts as a buffer zone for Jakarta and a recreational resort for Jakarta's citizens (the Indonesian context); and it provides a center for International Conferences (the international context). Therefore, it is proposed that Bogor should become a trading and services city, an industrial city, a settlement resorts city, a scientific tourism city, and an educational city.

Bogor exhibits diverse land utilization: irrigated rice fields (100.6 ha), dry fields (147.97 ha), plantation estates (30.96 ha), forests (15.0 ha), lakes and fish ponds (11.47 ha), pekarangan/home gardens (86.83 ha), settlements (621.73 ha), and other land uses (CBD, recreational resorts, industrial estates and cemeteries: 170.67 ha). Agricultural biodiversity is mostly found in urban agricultural areas such as farmlands for rice (*Oryza sativa* L.),



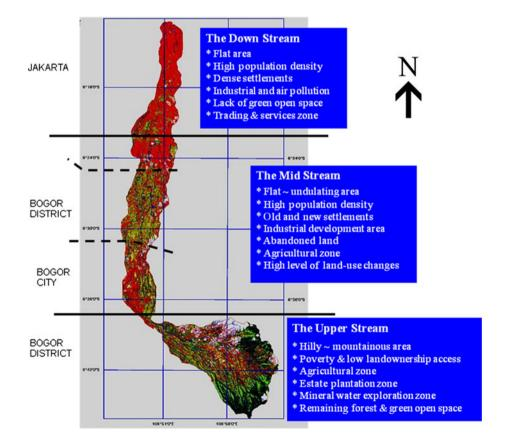
corn (Zea mais L.), soybean (Soya max Piper), cassava (Manihot esculenta Crantz), sweet potato (Ipomea batatas Lamk), groundnuts (Arachis hypogaea L.), yams (Colocasia esculentum Schott), tomatoes (Lycopersicum esculentum Mill.), long beans [Vigna sinensis (L.) Savi ex Hassk], and red chilies (Capsicum annuum L. forma typica).

Some research, especially that related to pekarangan (Indonesian home gardens), which has focused on biodiversity in urbanized vegetational structures, has been held in the landscape ecological unit of the Ciliwung watershed (Fig. 3) and the Cianjur watershed, which covers the Bogor-Puncak-Cianjur (BOPUNJUR) region (Arifin 2004; Arifin et al. 2001). We elucidated the species richness of pekarangan from the upstream to the downstream regions of each watershed. Furthermore, we analyzed plant species number among the most rural, the intermediate, and the most urban pekarangan. Pekarangans are generally regarded as being very complex, species-rich agroforestry systems that have been managed in a sustainable manner over decades or even centuries. In many densely populated tropical regions, pekarangans appear to be the last forestlike islands surrounded by increasingly extended, uniform staple crop fields. In these areas, pekarangans, with their multilayered vegetation structures, serve as an important habitat for wild flora and fauna. Pekarangans fulfill not only important ecological functions but also many social and cultural functions (Kehlenbeck et al. 2007).

Plant species in the pekarangan were divided into ornamental plant species and non-ornamental plant species. The ratio of ornamental to non-ornamental species and the ratio of the number of individuals of each were calculated for each site (Arifin 1998). In the Bogor-Puncak-Cianjur (BOPUNJUR) region, changes in pekarangan plant diversity were studied along an urban-rural continuum, as well as along an elevation gradient. To investigate the effects of urbanization, the vegetative structures and compositions of 115 pekarangans in six villages were studied (Arifin et al. 1998). The six villages differed in their urbanization levels: one was a rural village, three were characterized as being intermediately urbanized, and two were urban villages. In each pekarangan, both ornamental and crop plants were inventoried. Pekarangan size ranged from 30 to 4,000 m²; the mean size was 270 m². A total of 440 plant species were grown in the 115 pekarangans combined, with about half of these species being ornamentals. The number of species in a pekarangan varied from place to place according to the local physical circumstances, the ecological characteristics of the plants, animal species, socioeconomic factors, and cultural factors (Abdoellah 1991).

Arifin (1998) and Arifin et al. (1998) showed that the number of plant species present varied widely among the

Fig. 3 Bogor land use in the unit of the midstream of the Ciliwung watershed (image from the Urban Forest and Spatial Analysis Lab., Faculty of Forestry, IPB)





115 pekarangans studied (Table 2). Mean species number per pekarangan did not differ markedly between the rural, intermediate and urban pekarangans. However, the mean number of non-ornamental plant species per pekarangan was markedly higher in rural than in urban gardens. The proportion of ornamental species among all plant species increased with the level of urbanization (40% in rural; 70% in urban pekarangans). Pekarangan size decreased continuously from rural to urban sites.

Bogor is surrounded by four mountains and tropical rainforests: Mt. Salak, Mt. Gede, Mt. Pangrango, and Mt. Pancar (Fig. 4). Some urban forests are available in or close to the city, such as the Forest Research and Development Agency (FORDA) forest, the Bogor Agricultural University Campus forest, the Cibinong forest, the Indonesian Institute of Science (LIPI) Ecopark, and the urban greenery of Sentul City.

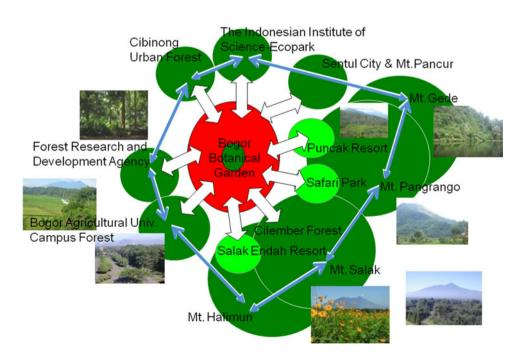
The Bogor Botanic Gardens (BBG), with an area of 97 ha, contributes a large green open space to the center of

Bogor City. It was established in 1817 by Casper Georg Carl Reinwardt. BBG is an ex situ flora collection, with a total of 2,972 species from 55 families. It provides shelter and habitat for wildlife such as birds, small mammals, and insects. There are more than 50 well-known species of birds that live in the BBG (Levelink et al. 1997), such as the kepodang (Oriolus chinensis), walik kembang (Ptilinopus melanospila), kutilang (Pycnonotus aurigaster), kucica (Copsychus saularis), and cinenen kelabu (Orthotomus sepium). Others include the cinenen biasa (Orthotomus sutorius), kowak (Nycticorax nycticorax), kuntul perak (Egretta internedia), kuntul perak kecil (Egretta garzetta), and burung udang/cekakak (Halcyon chloris). Good ecological connectivity among the BBG and other green open spaces such as urban forests, parks, mixed gardens and pekarangan occur in Bogor as well as in its vicinity. Habitat diversity in BBG-i.e., riparian zones, ponds, lawns, dense bushlands and high trees—is very important for the sustainability of birds and other wildlife.

Table 2 Mean sizes and mean diversity characteristics of useful and ornamental plant species (ranges in parentheses) of 115 home gardens studied in six villages with different urbanization levels in Cianjur and Bogor, West Java, in 1995

Village urbanization level	HG size (m ²)	Mean plant spp. no. per HG (range)	No. of ornamental spp./HG	No. of total plant individuals per 100 m ²	No. of ornamental individuals/100 m ²
Rural $(N = 30)$	530	36 (6–82)	14	63	29
Intermediate 1 $(N = 21)$	380	49 (32–79)	25	72	40
Intermediate 2 ($N = 10$)	190	32 (7–85)	14	107	59
Intermediate 3 ($N = 20$)	130	20 (2–53)	11	58	34
Urban 1 ($N = 10$)	70	34 (18–63)	24	280	233
Urban 2 ($N = 24$)	90	37 (16–78)	26	240	201

Fig. 4 Ecological network in Bogor City and its vicinity





Much of the wildlife of the region—avian, insect, mammal, reptile, amphibian, and fish species—migrate from one habitat to the other through the green corridors in Bogor (i.e., river greenways, highway greenbelts, green railways among the mosaic landscapes). From the perspectives of landscape ecology (landscape structure, function, and dynamics) and the realization of functional space structure in urban areas, in many cases greenways provide a culturally and aesthetically pleasing network of green spaces, and represent areas where the urban population can mentally unwind (i.e., relax) (Tashiro 2009).

Sentul City

Sentul City is a township development with an area of ca. 3,000 ha that is located 5 km from the city of Bogor. This city was established in 1994. It is 300–600 m above sea level and located on a hilly area surrounded by mountains, forests and waterfalls. The average daily air temperature is a minimum of 22°C and a maximum of 30°C. This city has a green area that is 65% of its total area (Utama 2009).

In order to bring renewal to Sentul City, the "City of Innovation" has defined four pillars of development that should enable the growth of Sentul City to be more comprehensive and rapid, in accordance with today's demands as well those of the future. One of these pillars is an ecocity concept, which is reflected in a plant biodiversity approach to gardens along 6.2 km of the main road (Fig. 5). This diversity of plant species can be seen in each settlement gate, traffic island, roadside and median landscape. With an area of 27 ha, there are 6,518 trees comprising 49 species. This does not include small trees, shrubs, bushes, herbs, lianas and grasses. Indonesia's World Record Museum (MURI) awarded Sentul City's street garden with the title of the "Largest Street Garden for Township Development" in November 2008. In August 2007, in collaboration with the Indonesia Tree Planting Foundation (YTPI), the Go-Green Program was launched with the planting of 15,000 trees. This shows the level of active participation associated with increasing the quality of the area in Sentul City (Utama 2009).

To strengthen the Eco-City and Education City pillars, on July 21, 2009, Sentul City signed an MOU with Bogor Agricultural University (IPB) to cooperate in four fields: the development of the eco-city concept; the development of a green implementation for buildings; the development of environment management methods; and the development of the IPB Education Facility in Sentul City. The first step was to conduct an inventory of the urban biodiversity by land-use units. Various land uses such as the Central Business District, settlement and housing complexes, recreation resorts, parks, golf courses, forest and catchment areas were identified. We found high biodiversity, with 76 species of trees present, and a total number of 32,876 individual trees in green open spaces (29.66 ha). However, only 68 of these species were identified (Table 3). Most of them were exotic species; there were only 27 native Indonesian species (39.7% of all species).

According to the Environmental Impact Assessment in 1994, Sentul City was considered a rubber plantation estate. It was found to contain 7 amphibian species, 23 avian species, 6 mammalian species, 7 reptilian species, and 7 fish species. More than 15 years later, Sentul City now has greater diversity in places and varied corridors of land use. It is thought that biodiversity has risen significantly from its previous status of a rubber plantation. Therefore, we need deeper landscape ecological research in order to elucidate biodiversity structure, function, and related dynamics.

Conclusion

There is no doubt that the importance of biodiversity in urban areas should be kept in mind. So why not start to reestablish biodiversity in the city in the literal sense (Rekittke 2009)? The awareness of stakeholders (i.e., the government, communities and companies) is very important if we are to gain the same perception of the eco-green concept and the implementation of eco-green projects directly in the environmental field. Money, time and power are all expended in order to preserve biodiversity by









Fig. 5 Plant biodiversity in the gardens along 6.2 km of the main road of Sentul City (*left-right*: diversity of plant species in a settlement gate; multi-strata of plants in the main traffic island; each

traffic island in each settlement cluster contains a sculpture that reflects the diversity of animal species present in the cluster; evergreen at the roadside and the median)



Table 3 List of tree species found in Sentul City and their origins

No.	Species	Origin	Exotic/native
1	Acacia mangium	Maluku Indonesia	Native
2	Alstonnia scholaris	Indonesia	Native
3	Araucaria heterophylla	New Zealand	Exotic
4	Areca cathecu	Malaysia, Philippines	Exotic
5	Artocarpus altilis	Pacific Islands	Exotic
6	Barringtonia asiatica	Indian Ocean	Exotic
7	Bauhinia blakeana	Continental Asia	Exotic
8	Bismarckia nobilis	Madagascar	Exotic
9	Brassaia actinophyla	Australia	Exotic
10	Calliandra calothyrsus	Central America, Mexico	Exotic
11	Callistemon citrinus	Australia	Exotic
12	Cassia fistula	Indonesia	Native
13	Casuarina sumatrana	Indonesia	Native
14	Cerbera odollam	Indonesia	Native
15	Chrysalidocarpus lutescens	Madagascar	Exotic
16	Cinnamomum burmanni	Indonesia	Native
17	Cocos nucifera	Pantropical	Native
18	Cryota mitis	Indonesia	Native
19	Cymbopogon nardus	Sri Lanka	Exotic
20	Cyrtostachys lakka	Indonesia	Native
21	Delonix regia	Madagascar	Exotic
22	Dillenia obovata	Indonesia	Native
23	Diospyros philippensis	Philippines	Exotic
24	Elaeis guineensis	West Africa	Exotic
25	Elaeocarpus grandiflorus	Indonesia	Native
26	Erythrina crista-galli	South America	Exotic
27	Ficus benjamina	Indonesia	Native
28	Ficus elastica	Indonesia	Native
29	Ficus lyrata	Africa	Exotic
30	Filicium decipiens	Sri Lanka	Exotic
31	Gmelina arborea	India, Burma, Sri Lanka	Exotic
32	Gnetum gnemon	Indonesia	Native
33	Hevea brasillensis	Brazil	Exotic
34	Hibiscus tiliacecus	Indonesia	Native
35	Hopea odorata	Myanmar	Exotic
36	Lagerstroemia indica	China and Japan	Exotic
37	Leucaena leucocephala	Tropical America	Exotic
38	Livistonia decipiens	Australia	Exotic
39	Livistonia rotundifolia	South East Asia	Exotic
40	Manilkara kauki	Indonesia	Native
41	Maniltoa schefferi	Pacific Islands	Exotic
42	Mascarena lagenicaulis	Mauritius	Exotic
43	Melia azedarach	Indonesia	Native
44	Michelia champaca	India	Exotic
45	Mimusops elengi	Indonesia	Native
46	Morinda citrifolia	Indonesia	Native
47	Pandanus tectorius	Malaysia, Eastern Australia, Pacific Islands	Exotic
48	Pandanus utilis	Madagascar	Exotic



Table 3 continued

No.	Species	Origin	Exotic/native
49	Paraserianthes falcataria	Indonesia, Maluku and Papua	Native
50	Phoenix roebelinii	Middle East	Exotic
51	Pinus merkusii	Indonesia	Native
52	Pisonia alba	Indonesia	Native
53	Plumeria rubra	Tropical America	Exotic
54	Podocarpus macrophyllus	New Zealand	Exotic
55	Polyalthea fragrans	Tropical and subtropical	Exotic
56	Polyalthea longifolia	India	Exotic
57	Pometia pinnata	Indonesia	Native
58	Pterocarpus indicus	Indonesia	Native
59	Ravenala madagascariensis	Madagascar	Exotic
60	Roystonia regia	Cuba	Exotic
61	Samanea saman	Tropical America	Exotic
62	Sandoricum koetjape	Indonesia	Native
63	Spathodea campanulata	Africa	Exotic
64	Swietenia mahagoni	Tropical America	Exotic
65	Syzygium polyanthum	Indonesia	Native
66	Tamarindus indica	n.a.	Native
67	Tectona grandis	Indonesia	Native
67	Uraria lagopodioides	Indonesia	Native

²⁷ species are native to Indonesia

improving environmental quality. The utilization of indigenous species for greening programs has been suggested, due to the propensity for native species to have high rates of successful adaptation, low maintenance due to their high suitability to local biophysical conditions, and their preservation of genetic resources. It would not perturb anyone living in the city from ecological, economic and sociocultural perspectives if native animals and plants were to recolonize the city. Finally, we reached the following conclusions:

- The use of native or indigenous species is encouraged in urban greening programs in order to maintain ex situ species conservation. Native species are inherently well suited to their original habitat.
- Urban open space is a potential landscape for biodiversity conservation when supported by a good ecological network.
- Good green space management should promote tropical evergreen design; it contributes to reducing emissions.
- In aggregate, pekarangan agroforestry systems can contribute significantly to a region's carbon budget while simultaneously enhancing the livelihoods of rural and urban communities.

Acknowledgments The authors would like to express special thanks to the Organizing Committee of Urban Biodiversity and Design URBIO2010—Implementing the Convention on Biological Diversity in Towns and Cities (international conference held in Nagoya, Japan, on 18–22 May 2010) for giving us the opportunity to publish this keynote paper in a special edition of *Landscape and Ecological Engineering*. We also express our gratitude to the Directorate General of Higher Education (DIKTI)—Indonesia for its support of our research through a competency grant (*Hibah Kompetensi*) for 2008–2010, and thank the GELs Programme of Hiroshima University for their support of this paper. Finally, we thank Diane Wildsmith M.Sc. Arch.—IDC/UI for proofreading this manuscript.

References

Abdoellah OS (1991) Definition and ecology of home gardens. In: Proceedings of the Seminar on Pekarangan Land: Development Possibilities and their Contribution to Farmers' Welfare. Center for Agro-Socioeconomic Research and Development (AARD), Ministry of Agriculture (MOA), Food and Agriculture Organization of the United Nations (FAO), Bali, pp 49–59

Arifin HS (1998) Study on the vegetation structure of Pekarangan and its changes in West Java, Indonesia (unpublished Ph.D. thesis). Graduate School of Natural Resources and Environmental Management, Okayama University, Okayam, p 123

Arifin HS (2004) An overview of a landscape ecology study on a sustainable bio-resources management system in Jakarta–Bogor–Puncak–Cianjur (JABOPUNJUR). Proc Int Semin: Towards Rural and Urban Sustainable Communities: Restructuring



- Human–Nature Interaction, Bandung, Indonesia, 6–7 Jan 2004, p 13
- Arifin HS (2009) Community participatory based toward Green City: practice learning from "Kotaku Hijau" (Green City) competition. In: Proceedings of the Green City International Symposium. Department of Landscape Architecture, IPB, Bogor, Indonesia, pp 33–40
- Arifin HS, Sakamoto K, Chiba K (1998) Effects of the urbanization on the vegetation structure of home gardens in West Java, Indonesia. Jpn J Trop Agric 42:94–102
- Arifin HS, Sakamoto K, Takeuchi K (2001) Study of rural landscape structure based on its different bio-climatic conditions in middle part of Citarum Watershed, Cianjur District, West Java, Indonesia. In: Proceedings of the First Seminar: Toward Harmonization Between Development and Environmental Conservation in Biological Production. Tokyo University, Japan, pp 99–108
- Arifin HS, Suhardi, Wulandari C, Pramukanto Q (2007) Study of landscape agroforestry in Mendalam River Basin, the Upper Stream of Kapuas Watershed, West Kalimantan Province (concept paper for the Indonesian Network for Agroforestry Education). In: SEANAFE Workshop, Chiang Mai, March 2007, p 7
- Arifin HS, Munandar A, Arifin NHS, Kaswanto (2009a) Watershed based harmonization of agriculture development on rural–urban landscape in Bogor–Puncak–Cianjur Region (Bopunjur). In: Proc Natl Semin: Agroforestry as the Future Sustainable Land Use, Bandar Lampung, Indonesia, 7 May 2009, pp 185–200
- Arifin HS, Wulandari C, Pramukanto Q, Kaswanto (2009b) Analisis Lanskap Agroforestri. IPB, Bogor, p 199
- Asis KTA (2010) Mempertahankan Indonesia Sebagai "Megabiodiversity Country" (Harian Ekonomi Neraca). http://bataviase.co.id/node/102461. Accessed 7 May 2010
- Bolund P, Hunhammar S (1999) Ecosystem services in urban areas. Ecol Econ 29:293–301
- Cornelis J, Hermy M (2004) Biodiversity relationships in urban and suburban parks in Flanders. Landsc Urban Plan 69:385–401
- Deni R (2009) Green cities policies in Indonesia. In: Proceedings of the Green City International Symposium. Department of Landscape Architecture, IPB, Bogor, p 28
- Departemen Kehutanan (2008) Rencana Kehutanan Tingkat Nasional (RKTN) Tahun 2010–2029. Departemen Kehutanan, Jakarta
- Jo HK (2002) Impacts of urban green space on offsetting carbon emissions for middle Korea. J Environ Manage 64:115–126
- Kehlenbeck K, Arifin HS, Maass BL (2007) Plant diversity in home gardens in a socio-economic and agro-ecological context. In: Tscharntke T, Leuschner C, Zeller M, Guhardja (eds) The stability of tropical rainforest margins: linking ecological, economic and social constraints. Springer, Berlin, pp 297–319
- Kim JE, Watanabe S, Hakim L, Nakagoshi N (2006) Urban green spaces and soil microbial diversity in Jakarta, Indonesia. Hikobia 14:459–468
- Kirmanto D (2009) Green Cities: challenges towards sustainable urban development. In: Proceedings of the Green City International Symposium. Department of Landscape Architecture, IPB, Bogor, pp 1–4
- Kumar BM (2006) Carbon sequestration potential of tropical homegardens. In: Kumar BM, Nair PKR (eds) Tropical homegardens: a time-tested example of sustainable agroforestry. Springer, Dordrecht, pp 185–204
- Kuncoro SA, van Noordwijk M, Martini E, Saipothong P, Areskoug V, Ekadinata A, O'Connor T (2006) Rapid agro-biodiversity

- appraisal (RABA) in the context of environmental service rewards. World Agroforestry Centre—ICRAF, SEA Regional Office, Bogor, p 106
- Lasco RD (2002) Forest carbon budget in Southeast Asia following harvesting and land cover change. Sci China C 45:55–64
- Levelink J, Mawdsley A, Rijnberg T (1997) Four guided walks: Bogor Botanic Garden. PT Bogorindo Botanicus, Bogor, p 57
- LIPI (2010) An alphabetical list of plant species cultivated in the Bogor Botanic Gardens. LIPI, Jakarta, p 320
- Nasrullah N, Suryowati C, Budiarti T (2009) The diversity of trees in roadside greenbelts in Jakarta. In: Proceedings of the Green City International Symposium. Department of Landscape Architecture, IPB, Bogor, pp 174–185
- Nurhariyanto, Nugroho P, Jihad, Joshi L, Martini E (2010) Quick biodiversity survey (QBS) guideline: for rapid agro-biodiversity appraisal (RABA) (TUL-SEA project flyer). World Agroforestry Centre—ICRAF, SEA Regional Office, Bogor, p 4
- Pham DU, Nakagoshi N (2007) Analyzing urban green space pattern and eco-network in Hanoi, Vietnam. Landscape Ecol Eng 3:143–157
- Pham DU, Nakagoshi N (2008) Application of land suitability analysis and landscape ecology to urban greenspace planning in Hanoi, Vietnam. Urban For Urban Greening 7:25–40
- Reich PB, Knops J, Tilman D, Craine J, Ellsworth D, Tjoelker M, Lee T, Wedin D, Naem S, Bahauddin D, Hendrey G, Jose S, Wrage K, Goth J, Bengston W (2001) Plant diversity enhances ecosystem responses to elevated CO₂ and nitrogen deposition. Nature 410:809–812
- Rekittke J (2009) From Green City to Urban Jungle. In: Proceedings of the Green City International Symposium: The Future Challenge. Department of Landscape Architecture IPB, Bogor, pp 20–27
- Roos MC (2003) Flora Malesiana 1991–2001? What has been achieved: revitalisation, momentum? What next? Telopea 10(1):1–10
- Roshetko JM, Delaneya M, Hairiah K and Purnomosidhi P (2002) Carbon stocks in Indonesian homegarden systems: can small-holder systems be targeted for increased carbon storage? Am J Alternat Agric 17:138–148
- Roshetko JM, Lasco RD, Angeles MSD (2007) Small holder agroforestry systems for carbon storage. Mitig Adapt Strat Glob Change 12:219–242. doi:10.1007/s11027-005-9010-9
- Srinivas H (2006) International trends in sustainable urban development. Implication for architects and urban planners. UN Environment Programme, International Environmental Technology Centre, Osaka, p 22
- Tan KW (2006) A greenway network for Singapore. Landsc Urban Plan 76:45–66
- Tashiro Y (2009) Green networking as an appropriate urban greening method to the Green City. In: Proceedings of the Green City International Symposium: The Future Challenge. Department of Landscape Architecture, IPB, Bogor, p 19
- Utama AB (2009) Sentul City development concept. In: Proceedings of the Green City International Symposium: The Future Challenge. Department of Landscape Architecture, IPB, Bogor, pp 31–32
- van Noordwijk M (2006) Agroforestry landscape analysis (AFLA) workshop material in Chiangmay. ICRAF, Bogor

